Ice Flight Photos

as of 27 February 2011

Photos by United States Coast Guard Air Auxiliary

Annotations and Corrections by John A Sperr

jsperr@hriyc.org www.hriyc.org

(1) Shrewsbury and Navesink Rivers

> 28 JAN 2011



(2) Sandy Hook Bay

> 28 JAN 2011



(3) Lower New York Bay

(4) Upper New York Bay

(5) Newark Bay

(6) Throgs Neck Bridge

(7) George Washington Bridge


> 06 FEB 2011




(8) Tappan Zee Bridge



(9) West Point (Choke Point)



(10) Newburgh Bridge



(11) Poughkeepsie



(12) Crum Elbow (Choke Point) 24 FEB 2011



(13) Hyde Park Anchorage (Choke Point)

24 FEB 2011

Crum Elbow



(14) Esopus Meadows (Choke Point)



(15) Kingston



(16) Saugerties



(17) Silver Point (Choke Point)



(18) Catskill



(19) Hudson Anchorage (Choke Point)




(20) Coxsackie



(21) Stuyvesant Anchorage (Choke Point)



(22) Castleton



(23) Albany



(24) Troy

